



# Orex Minerals Inc.

A Time of Opportunities in Mexico Exploring for Gold and Silver

May 2024



### Forward Looking Statements



#### A Member of Belcarra Management Group Ltd.

#### CAUTIONARY NOTE TO US INVESTORS

The United States Securities and Exchange Commission ("SEC") permits US Mining companies, in their filings with the SEC, to disclose only those mineral deposits that a company can economically and legally extract or produce. We use certain terms in this presentation, such as "measured", "indicated", and "inferred" resources, which the SEC guidelines strictly prohibit US registered companies from including in their filings with the SEC. Any estimates of mineral resources shown in Orex Mineral Inc.'s presentation have been prepared in accordance with definition standards of the Canadian National Instrument 43-101 Standards of Disclosure for Mineral Projects ("NI 43-101"), which may differ from definition standards of the United States Securities and Exchange Commission ("SEC") Industry Guide 7.

#### **QUALIFIED PERSON**

All technical content found in the Orex Minerals Inc. presentation has been reviewed & approved by Ben Whiting, MSc., P.Geo., President & CEO of Orex Minerals Inc. and a Qualified Person under Canadian NI 43-101 Standards of Disclosure for Mineral Projects.

This presentation of Orex Minerals Inc. (the "Company") contains "forward-looking information" within the meaning of the United States "Private Securities Litigation Reform Act of 1995" and applicable Canadian securities legislation. Statements containing forward-looking information express, as at the date of this presentation, the Company's plans, estimates, forecasts, projections, expectations, or beliefs as to future events or results and Orex does not intend, and does not assume any obligation to, update such statements containing the forward-looking information. Generally, forward-looking information can be identified by the use of forward-looking terminology such as "plans," "projects," or "projected," "expects," or "does not expect," "is expected," "estimates," "forecasts," "scheduled," "intends," "anticipates," or "does not anticipate," or "believes," or variations of such words and phrases, or statements that certain actions, events or results "may," "can," "could," "would," "might," or "will be taken," "occur," or "be achieved." Statements containing forward-looking information include, but are not limited to, statements with respect to the anticipated economic returns of any of the Company's projects, the expected results from exploration activities, the economic viability of the development of newly discovered ore bodies, the accuracy of mineral resource estimates, future production levels, the requirements for additional capital, the results of drilling, and Orex's commitment to, and plans for developing, newly discovered and existing mineralized structures.

Statements containing forward-looking information involve known and unknown risks, uncertainties and other factors that may cause the actual results, level of activity, performance or achievements of Orex Minerals Inc. and its operations to be materially different from those expressed or implied by such statements. Such factors include, among others, the actual results of current exploration activities, future prices of silver and gold, unpredictable risks and hazards relating to the development of our projects, and the speculative nature of exploration and development. Although the Company has attempted to identify important factors that could cause actual results to differ materially from those contained in forward-looking statements, there may be other factors that cause results to be materially different from those anticipated, described, estimated, assessed or intended. There can be no assurance that any statements containing forward-looking information will prove to be accurate as actual results and future events could differ materially from those anticipated in such statements.

Accordingly, undue reliance should not be placed on statements containing forward-looking information.



### It Takes a Team



#### Belcarra Management Group Ltd.

Orex's management team, a part of the **Belcarra Group**, has the proven technical skills to discover & develop quality exploration projects that maximize shareholder value---the same team is recognized for the **discovery** of Orko Silver Corp's **La Preciosa Silver-Gold Deposit** in Durango, Mexico, amongst other discoveries.

Board of Directors, Management and Technical Advisors							
Ben Whiting, M.Sc., P.Geo.	President & CEO	Director					
Ross Wilmot, C.P.A., C.A.	Chief Financial Officer	Director					
Art Freeze, P.Geo.	Technical Advisor	Director					
Steve Cope	Senior Director, Corporate Development						
Alicia Ford	Manager, Business Development						
Gary Cope	Financial Advisor						
David Gunning, P.Eng.		Director					
W. (Harry) White, M.B.A.		Director					



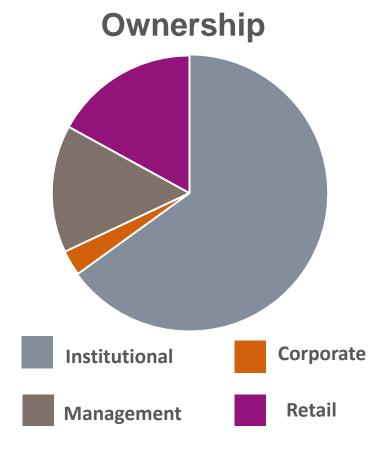
### Share Structure and Shareholders



Management Group Ltd.

Orex Minerals Inc.				
Listing	TSX.V: REX			
Share Price	\$0.21			

Research Coverage						
Analyst	Company					
Taylor Combaluzier	Red Cloud Securities					



Notable and Major Shareholders						
Institutional	65%					
Ingalls and Snyder Brokerage Accounts						
US Global Investors						
Sprott						
Fresnillo Mining	3%					
Management	15%					
Retail	17%					

Capital Structure						
Shares Outstanding	19.96 M					
Options (avg. price \$1.24)	0.847 M					
Warrants (avg. price 0.25)	1.22M					
Fully Diluted Shares	22.03 M					

As well as exploration projects, Orex holds a 2% NSR on Barsele Gold deposit, which Agnico Eagle can purchase for US\$5M



## Project Portfolio



#### **MEXICO – VALENCIANA PROJECT**

Silver – Gold – Base Metals ..... 100% Orex


#### **MEXICO – CONETO PROJECT**



Gold – Silver ..... JV with Fresnillo PLC

#### CANADA – JUMPING JOSEPHINE PROJECT

Gold – Copper ..... 100% Orex



Sulphide Mineralization at the Valenciana Project



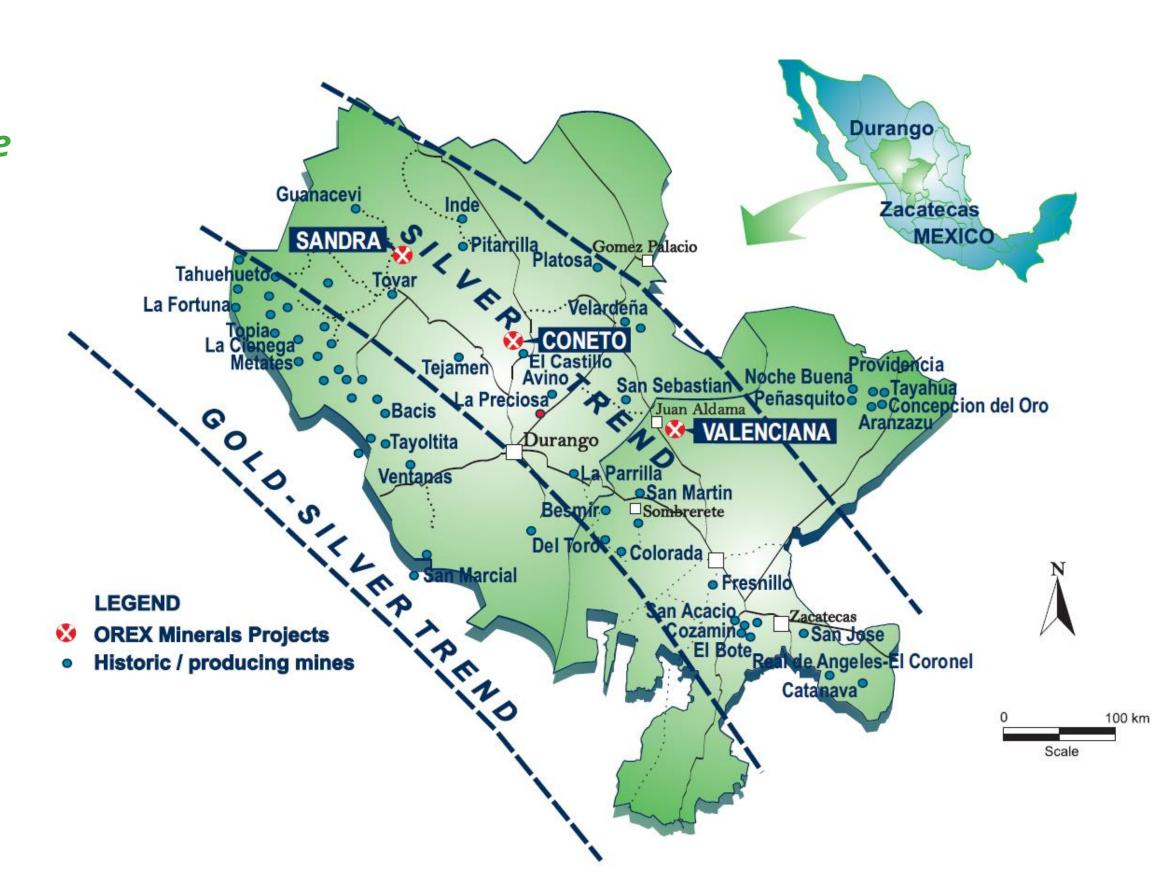
## Durango Project



#### Well Established History in the Silver Trend of Mexico

Located in the heart of the "Mexican Silver Trend" which hosts some of world's largest silver deposits:

- Fresnillo
- Guanajuato
- La Pitarrilla
- La Preciosa
- Real de Angeles
- Zacatecas
















#### Valenciana District, Zacatecas State, Mexico

- Located north of the village of Valenciana in northern Zacatecas State, 30 kms north of the Nieves Mining District
- Situated in the Mesa Central in the heart of the "Mexican Silver Trend"
- 100% option LOI on central mineral concessions for 277 hectares
- Evidence of early production history, but the district remains underexplored by modern methods
- A new district consolidation project








#### Valenciana District, Zacatecas State, Mexico

- High-grade Ag-Au-(Pb-Zn) epithermal vein system hosted in Cretaceous sediments and Tertiary rhyolite and monzonite intrusive rocks
- Extensive hydrothermal alteration zone
- 10 diamond drill holes in 1996 completed by Pan American Silver Corp. 11 short RC holes completed by Silver Standard Resources in 2003
- Main Valenciana vein followed for over 2.7 kilometres
- Additional exploration targets in the camp







#### Valenciana District, Zacatecas State, Mexico

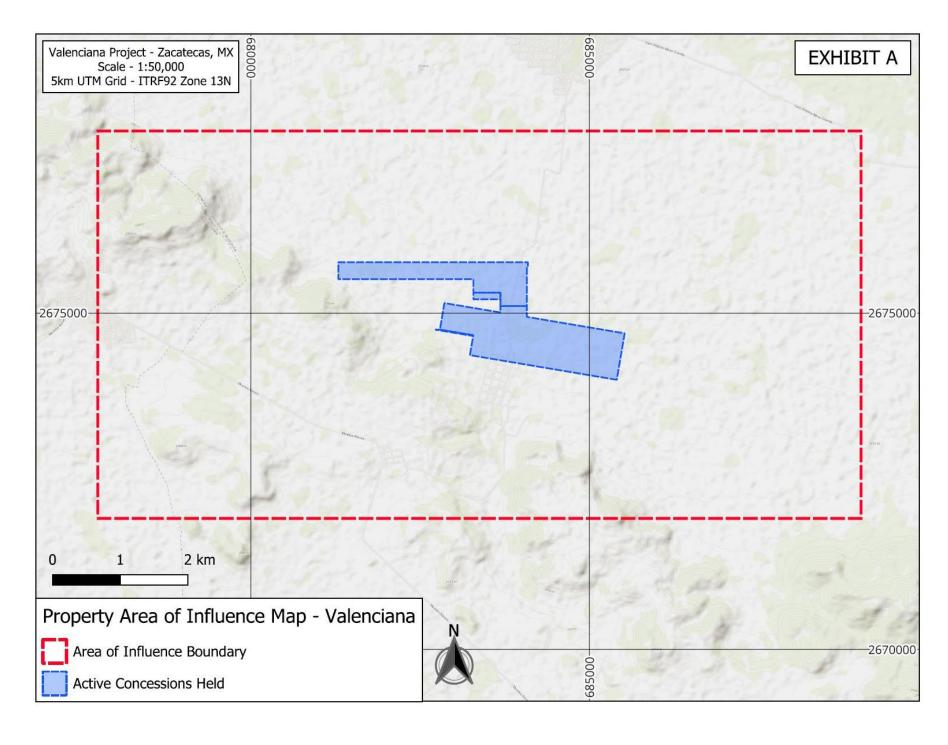
#### **Historical Work**

- 277 hectares of active concessions located in the Valenciana District in Zacatecas, Mexico cover 2.7 km of the Valenciana vein system
- Work obligations paid for multiple years
- Rediscovered potential in 1996 when the first samples were taken by LCI
- Early production with no known production records, but many old workings, shafts and adits





Management Group Ltd.



#### Valenciana District, Zacatecas State, Mexico **Historical Work**

- The stand-alone central target area is well covered by land position
- Additional attractive targets identified on surrounding concessions – potential to consolidate the district to maximize exploration opportunity





#### **Project History**

- 1996 -2003: La Cuesta International, Inc. (LCI) visits property, 71 rock-chip samples
- 1996: 10 diamond core holes completed by Pan American Silver
- 2002: At the recommendation of LCI, Silver Standard (now SSR Mining) acquires 4,760 ha land position around La Valenciana
- 2003: SSR VLF survey and 9 RC drill doles
- 2011-2012: SSR Geochem programs, 263 SSR rock-chip samples,
   762 soil samples
- 2012-2013: SSR geophysics, airborne magnetics and radiometrics, ground line dipole-dipole IP survey
- 2023: Orex Minerals Inc. Announces acquisition of Valenciana
   Project



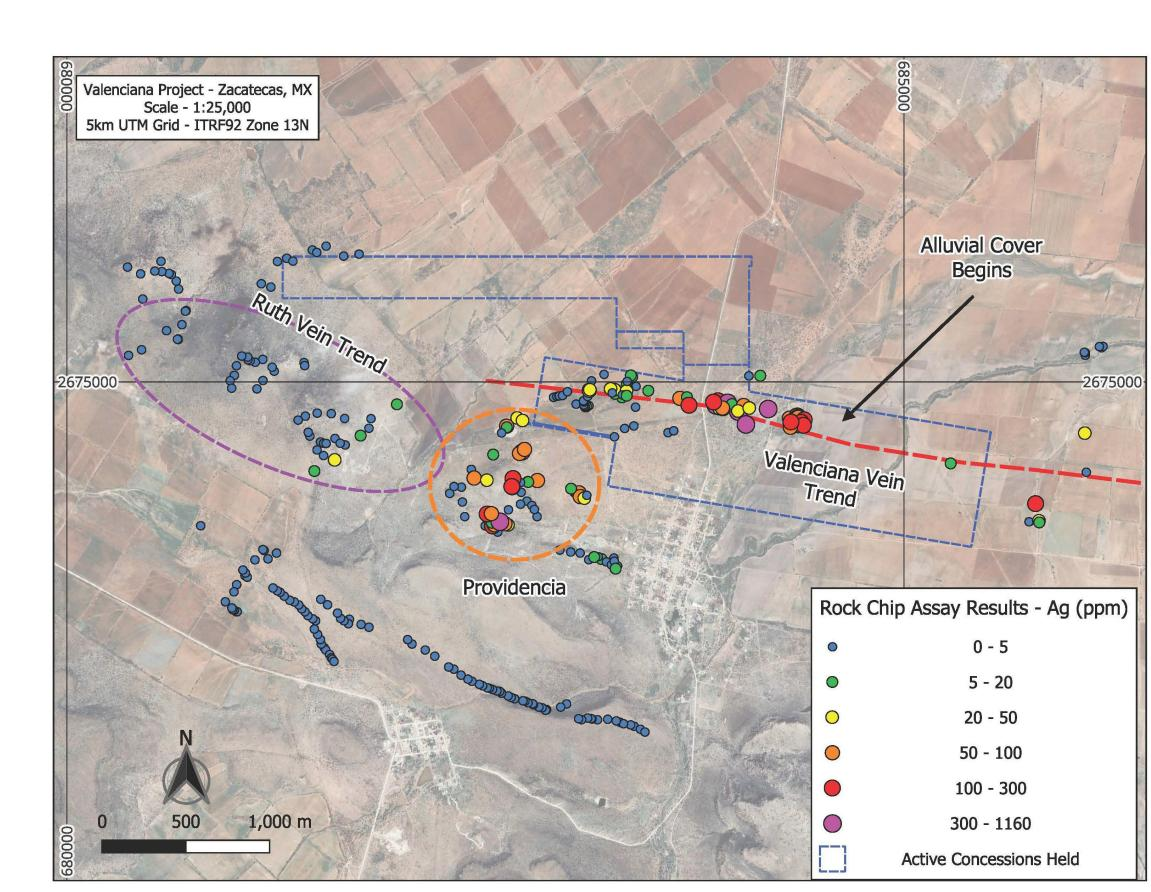
Old Mine Workings on the Valenciana Project





#### Silver Geochemistry

- 334 Rock Chip Samples but sampling is limited due to extensive post-mineral cover
- High assay of 1,160 ppm Ag
- Silver concentrated along the main W-NW vein trend and around the Providencia prospect area
- 52 Samples > 50 ppm Ag

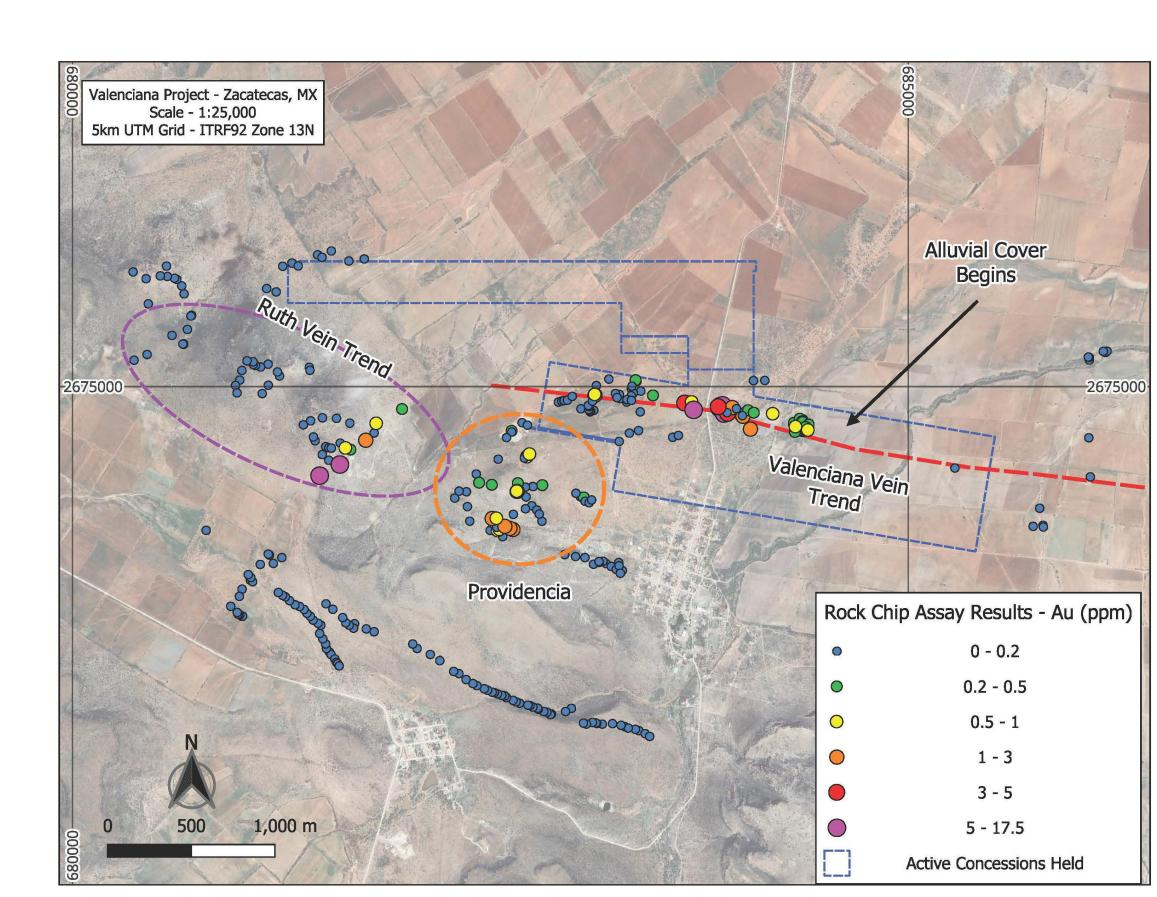






#### **Gold Geochemistry**

- 334 Rock Chip Samples
- High assay of 17.5 ppm Au
- Gold anomalies distributed similar to Ag, but Au:Agratio increases to the west
- 25 Samples > 1.0 ppm Au

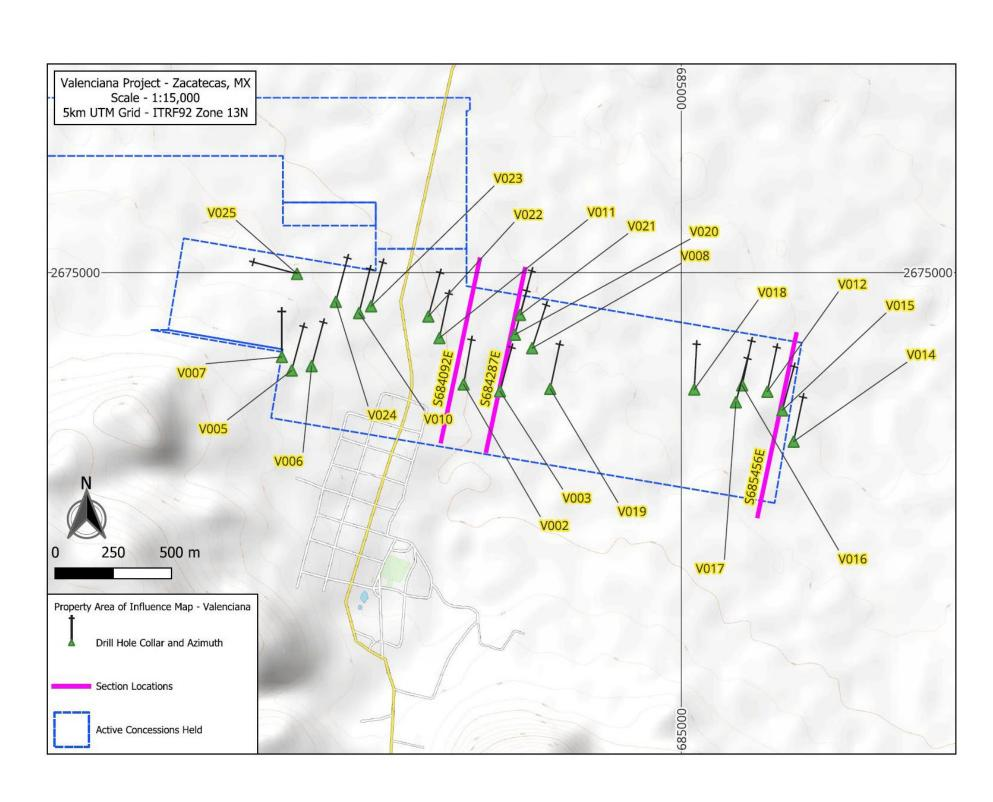






#### **Drilling**

- Data for 21 drill holes (Diamond and R.C.)
- Deepest drill hole (V002) penetrated just over 300m
- Bottomed in 2.19 m of 2.5 ppm Au, 1,115 ppm Ag, and 1.9% Pb+Zn
- Average drill hole depth 150 m
- Multiple high-grade drillhole intercepts across the strike-length of the property







#### Select Drill Intercepts

Hole	From (m)	To (m)	Core Length	Au (g/t)	Ag (g/t)	Ag-Eq (g/t)	Pb (%)	Zn (%)
V-002	282.99	284.90	1.91	1.37	322	438	0.56	1.45
V-002	297.43	299.62	2.19	2.50	1,115	1,328	0.50	1.40
V-003	262.10	263.06	0.96	2.15	595	778	1.63	3.28
V-003	275.02	276.89	1.87	1.05	739	828	1.10	2.71
V-011	129.24	131.74	2.50	1.75	188	337	0.23	1.32
V-011	138.40	141.91	3.51	0.91	58	135	1.03	2.69
V-012	65.93	78.85	12.92	1.38	101	218	1.20	1.05
V-015	73.00	74.00	1.00	0.60	149	200	3.91	2.94
V-020	55.00	63.00	8.00	1.10	214	308	0.60	0.87



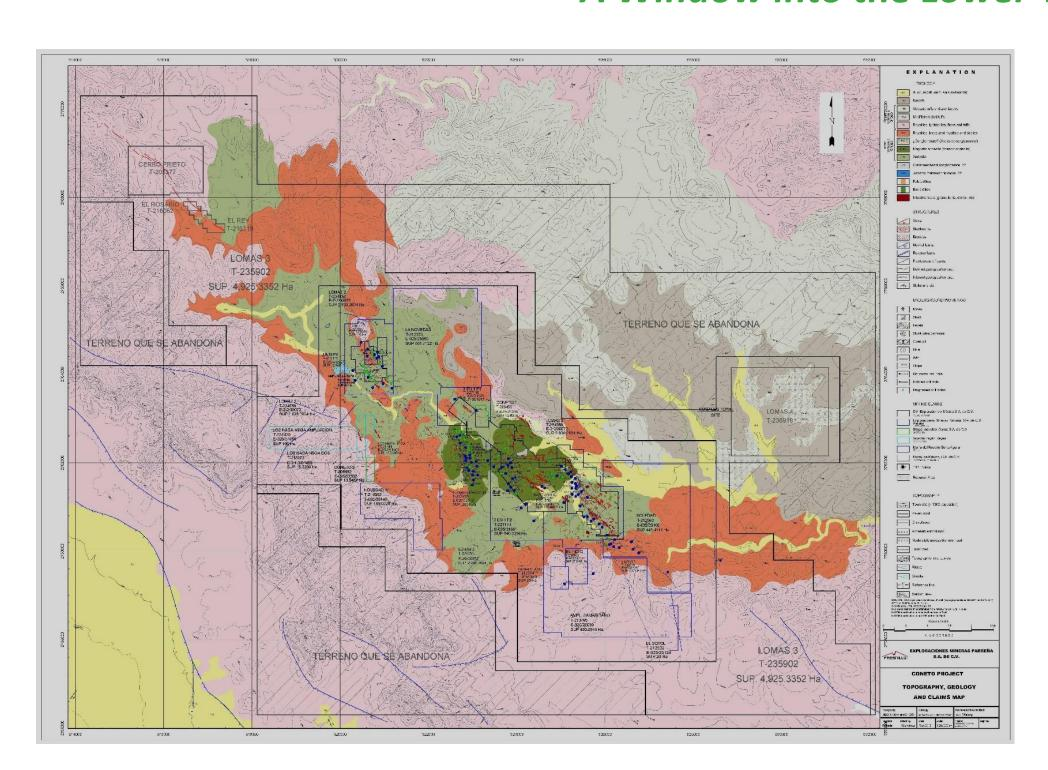








### The Coneto Mining Camp A Window into the Lower Volcanic Series



Marcasite mineralization, Durazno quartz vein, Coneto property.








#### Coneto de Comonfort, Durango State, Mexico

- Located 100 km N of Durango, Mexico, in the prolific Mesa Central.
- JV Partner is Fresnillo Mining PLC.
- 45% ownership of ~4,800 hectares (11,860 acres) of mineral concessions.
- Coneto Mining Camp has over 450 years of mining history, yet parts of the district remain underexplored by modern methods.
- Fresnillo has spent over \$6 M on exploration to earn 55%.
- SRK Consulting completed the first NI43- 101 Resource Estimate.







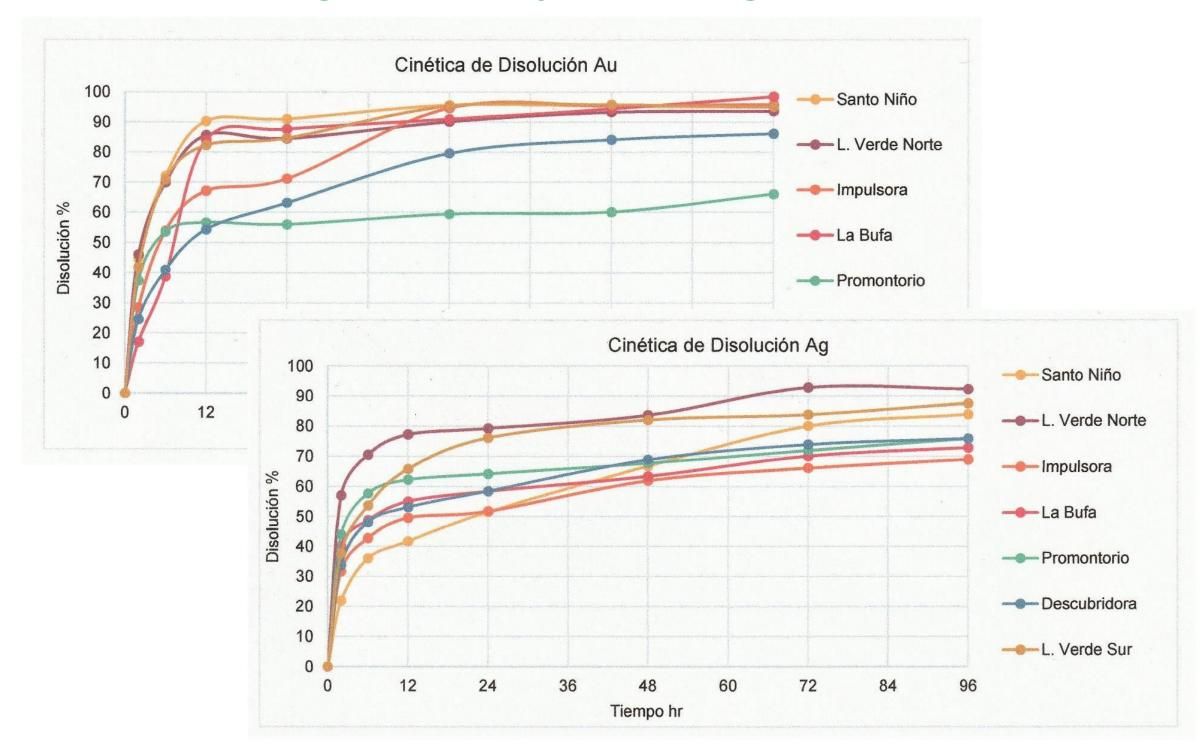
#### Select Drill Intercepts

Hole	Vein	From (m)	To (m)	Core Length (m)	True Width (m)	Au (g/t)	Ag (g/t)	Ag-Eq (g/t)
CC-10-12	Impulsora	109.40	123.90	14.50	13.65	0.94	48	105
	Incl.	116.00	120.90	4.90	4.60	1.60	115	211
CC-10-20	Loma Verde	144.50	148.10	3.60	3.12	0.98	292	351
	Incl.	145.00	147.60	2.60	2.25	1.14	369	437
BCO-02	Loma Verde	268.45	281.00	12.55	10.27	3.08	138	299
	Incl.	269.95	278.00	8.05	6.34	4.22	168	390
BCO-11	La Bufa	116.35	122.75	6.40	5.23	2.41	129	256
	Incl.	120.35	122.75	2.40	1.98	6.08	187	<b>50</b> 6
	Santo Niño	395.40	398.70	3.30	2.70	4.34	612	840
	Incl.	397.50	398.70	1.20	0.98	11.77	1,655	2,273
BCO-66	Loma Verde	364.75	369.60	4.85	3.45	3.22	238	432
	Incl.	367.30	369.60	2.30	1.63	6.72	496	899
BCO-68	Durazno-A	361.60	362.65	1.05	0.86	34.50	30	2,100
	Durazno	426.00	434.45	8.45	6.92	1.71	3	105
	Incl.	433.00	434.45	1.45	1.19	5.03	6	<sup>1</sup> 3 <sup>0</sup> 08





Excellent Metallurgical Recovery - Five Zones Average over 93% for Gold, Highest at 98.5%






### Coneto Diamond Drill Core



106 drill holes for 38,613 metres on 12 targets






### Coneto Diamond Drill Core



#### Oxide Mineralization






### Coneto Diamond Drill Core



#### **Sulphide Mineralization**



Hole BCO-11 – Sample # 324423

Au = 38.3 g/t - Ag = 4,990 g/t

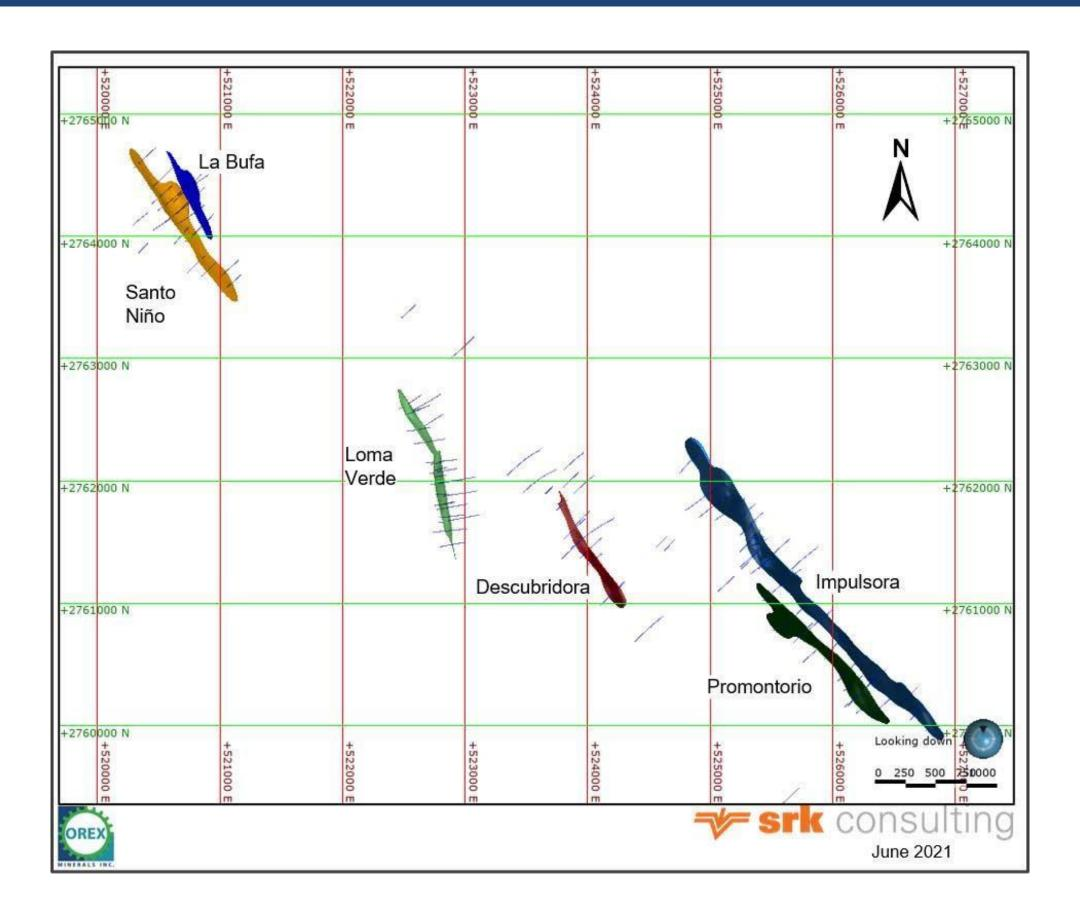
Cu = 1.39% - Pb = 2.51% - Zn = 3.51%



### Coneto Resource Estimate Zones



A Member of Belcarra Management Group Ltd.





### Coneto Resource Estimate



**Coneto Project – First Inferred Mineral Resource Estimate** 

Re: Machuca et al., 2021, SRK Consulting (Canada) Inc.

Issue Date: October 20, 2021. Effective Date: August 30, 2021.

Inferred Mineral Resource										
Zone	Tonnes (1000s)	Au (g/t)	Ag (g/t)	Au-Eq (g/t)	Au Oz (1000s)	Ag Oz (1000s)	Au-Eq Oz (1000s)			
La Bufa	264	2.44	85	3.34	21	717	28			
Santo N.	901	1.10	163	3.17	32	4,718	92			
Loma V.	1,920	1.32	165	3.58	81	10,148	220			
Descub.	280	0.91	141	2.69	8	1,266	24			
Promon.	690	2.31	50	3.13	51	1,108	69			
Impuls.	1,270	2.28	28	2.57	93	1,154	105			
Total:	5,325	1.67	112	3.15	286	19,111	538			





## Jumping Josephine Gold Project



#### West Kootenay Region, Southwestern BC, Canada

- 100% ownership of 11,200 hectares (28,700 acres) in the West Kootenay Region, Southwestern BC, Canada
- NI 43-101-compliant resource estimate (cut-off of 0.5 g/t Au) that has defined 34,000 ounces of gold indicated (363,000 tonnes @ 2.95 g/t Au) and 30,000 ounces of gold inferred (448,000 tonnes @ 2.08 g/t Au) (June 24, 2011)
- 40 km North of Teck's Smelting Operations in Trail, BC
- Easy all-weather road access, moderate terrain, low exploration costs





### All Projects Resource Summary



#### Mineral Resources by Project

Project	Tonnes (1000s)	Ag (g/t)	Au (g/t)	Ag Oz (1000s)	Au Oz (1000s)	AgEq Oz (1000s)	%- Orex	Orex Share	
Indicated Resources									
J-J	363		2.95		34	2,582	100	2,582	
	Inferred Resources								
J-J	448		2.08		30	2,247	100	2,247	
Sandra	9,800	106		33,300		33,300	40	13,320	
Coneto	5,325	112	1.67	19,111	286	40,561	45	18,252	
	Total Info	erred		52,411	316	76,108		33,829	

Silver Equivalent is estimated using a 75:1 gold to silver ratio.

Sandra Project - re: Collins et al, 2016 - Mining Plus Canada Consulting Ltd.

Coneto Project - re: Machuca et al, 2021 - SRK Consulting (Canada) Inc.

Jumping Josephine Project - re: Turner et al, 2011 - Apex Geoscience Ltd..



# Community Engagement







Community Engagement is a component of the ongoing ESG (Environmental – Social – Governance) efforts, which Orex has been performing for many years.



#### Orex Current Activities



#### **Current Projects & Upcoming Catalysts**

**Valenciana** – Newest property acquisition. District land assembly and community engagement initiated.

**Coneto** – SRK recommended a \$US 6.4 million program. Hyperspectral imaging alteration studies underway.

**Community Engagement – Social/Environmental Programs.** 

**Acquisitions** – Examinations of new property submissions underway.







## Orex Advantage



#### Diversified Opportunity with Blue Sky Potential

Three projects in two strong mining jurisdictions, plus NSR holdings.

JV partnerships and relationships with multiple major companies


Established presence in the Silver Trend of Mexico, and examining new property submissions

Strong technical team with ability to unlock value

Management team experienced at delivering results







### Learn More



#### For More Information Contact:

Ben Whiting, P.Geo. President, CEO and Director info@orexminerals.com

Alicia Ford **Manager of Business** Development info@orexminerals.com

Orex Minerals Inc.

(TSXV: REX | OTCQB: ORMNF)

www.orexminerals.com info@orexminerals.com

